

# Return on Environment Study

An Approach to Develop a Healthy Environment and Sustainable Economy

#### **ACKNOWLEDGEMENTS:**

Our thanks to the East Coventry Township for its interest, participation, and support. Finally, to Jeanne Ortiz, Audubon Pennsylvania, who provided leadership and support.



#### **TABLE OF CONTENTS**

- 01. Summary
- 02. Why ROE?
- 03. Place
- 04. Biological Diversity is Critical to Our Survival
- 05. We Need to Keep Water Clean at the Source
- 06. Eco-Pricing
- 07. Outdoor Recreation and Reduced Health Care Cost
- OP 08. Property Value
- ON O9. Creating a Sustainable Environment and Economy
- 11 10. We Can't Afford Not to Protect Open Space
- 12 11. Putting ROE to Work

#### **GLOSSARY**

#### **METHODOLOGY**

https://kittatinnyridge.org/explore/roe/

This project was funded by the William Penn Foundation through the Delaware River Watershed Initiative.

## 01. SUMMARY

East Coventry Township is a rural landscape, with rural values and time-honored traditions that are facing the winds of change.

Nature has been part of East Coventry Township's heritage, culture, economy, and sense of place ever since it was founded in 1718. Green, rolling hills and agricultural fields and forests support songbirds and wildlife and beautiful vistas reflect the township's rural character and values. However, growth in surrounding townships and the region are harbingers of change.

The purpose of this report is to explain the financial value of nature in East Coventry Township. We call this "Return on Environment (ROE)." This ROE study can help policymakers, businesses and residents make informed choices about growth, economic development, infrastructure, tourism, recreation, and stewardship investments, while protecting the environment.

Nature is the lifeblood of East Coventry Township's culture and economy. Open spaces are where nature thrives. Natural areas provide many recreational opportunities from hunting and fishing to hiking trails, bicycling and horseback riding. Wildlife is visible and abundant.

Nature is serious business, ROE is real, significant and impacts everyone. Placing a dollar value on nature helps policymakers, businesses and residents see nature as a portfolio of financial assets rather than a commodity or added expense.

Nature provides clean water, stormwater management and flood protection, pollination, nutrient absorption, aquatic and terrestrial habitat, carbon sequestration, air pollutant

Keystone Conservation Trust, August 2020

removal, erosion control, and biological control—free of charge. Once disrupted or destroyed, nature's services must be replaced at the taxpayers' expense.

Nature is an invisible economy. More than just pretty places, nature provides millions of dollars each year to East Coventry Township in the form of avoided costs for natural system services, decreased health care costs, and revenues from outdoor recreation (See *Figure 1*).

The ROE estimates in the study are not about intrinsic value, but rather an explanation of what governments and people have been willing to pay for nature's services once nature has been disrupted or destroyed. As an example, avoided costs mean taxpayers will not have to pay to construct new infrastructure to manage and treat more stormwater and drinking water and will not incur greater cleanup costs from natural disasters, as long as nature is intact.

Figure 1. The Financial Benefits of ROE

# **East Coventry Township's Annual Return on Environment**

\$8.17 million

**Natural system services** 

\$2.3 million

Value of existing riparian buffers

\$3.3-6.6 million

**Outdoor recreation annual revenues** 

\$3.3 million

Health care cost savings attributed to open space and exercise

It is extremely difficult to have a strong economy without a healthy environment and plenty of open space. Unfortunately, because Mother Nature does not write receipts, nature's economy is often overlooked or undervalued in policy debates, business and land use decisions, and personal choices.

A major challenge for East Coventry Township is how to balance the pattern of growth with the community's existing quality of life, health, low cost of living, sense of place and the economic value provided by open space.

A second, and possibly more important and difficult challenge, is how to balance the health of natural systems to support a sustainable economy. Research shows that the most efficient way to avoid excessive future costs is to increase the connectivity of large forests and riparian corridors now so that they may function and retain resiliency under a wider range of climatic conditions. These are called Green Ribbon Landscapes.

The careful protection, management, and use of natural resources are essential to the long-term sustainability of nature and the local and regional economies. Also, the U.S. Environmental Protection Agency (EPA) recommends that townships protect riparian corridors and connections between large forests, to be more resilient to the anticipated effects of climate change. <sup>1</sup>

How land is used has the greatest impact on water quality and a healthy environment. Unfortunately, Pennsylvania has consumed more land per person than any other state, over the past 30 years. Sprawl has been accelerating the fragmentation and depletion of forests, wetlands, and other open areas where natural system services occur.<sup>2</sup>

Commercial and industrial development, farms, and open land generate more revenue than they require back in services. However, for every dollar received from residential development, a township pays \$1.11 to provide services like roads and schools. The real value of development is the revenue provided minus the cost of services and the loss of ROE to the township.<sup>3</sup>

Keystone Conservation Trust, August 2020

Another impact from sprawl and climate change is the loss of critical habitat. Bird populations in North America are in a freefall. A study published in the journal *Science* found that North America has lost nearly 3 billion birds, or 29% of its avian population since 1970 and many species are in "conservation need," meaning they lack adequate habitat. <sup>4</sup>

The National Audubon Society released Survival by Degrees: 389 Bird Species on the Brink stating, "The fate of birds and humans are deeply connected. If an ecosystem is broken for birds, it is—or soon will be—for people as well. And right now, in no uncertain terms, we're facing a bird emergency... science shows that a majority of North American bird species—even familiar and beloved birds like the Wood Thrush and American Robin—are at risk of extinction from climate change." <sup>5</sup> The authors of this recent research say, "The best time to plant a tree was 20 years ago. The next best time is now." <sup>6</sup>

Birds are a good biological indicator. Increases in temperature impact birds and animal populations, which can increase insect populations and defoliate trees. Infestations of insects, snakes and rodents are likely due to the loss of birds. <sup>7</sup>

We need a new business model. Growth should be economically sound and enhance community culture and values. Officials need information on full-cost accounting for new development including revenues, cost of services, like maintaining roads and schools, and the loss of ROE. This ensures financial value for the entire community and those who live nearby and downstream.

Clearly, conservation decisions are strategic to today and to the future. While nature can replace itself, once disrupted or destroyed, natural system services will be diminished for 50-120 years until they reach full capacity. It can take 400 years for a non-native plant to naturalize. 8 In the meantime, residents assume

the tax burden of replacing the services once provided by nature, free of charge. That is why conservation and protecting nature are good business strategies.

Map 1 shows the ROE values for East Coventry Township. The ROE map is the base map for the ROE Interactive Map Series. The purpose of the ROE Interactive Map Series is to show the relationship between different financial data layers related to the use of land and natural system services.

The link to the ROE Interactive Map Series is: https://wplan.maps.arcgis.com/apps/webappviewer /index.html?id=23b79f2f6bd94c4da5f3621eee7fcd3 4

The highest value land cover types are wetlands and riparian forests, floodplains, and large forests.

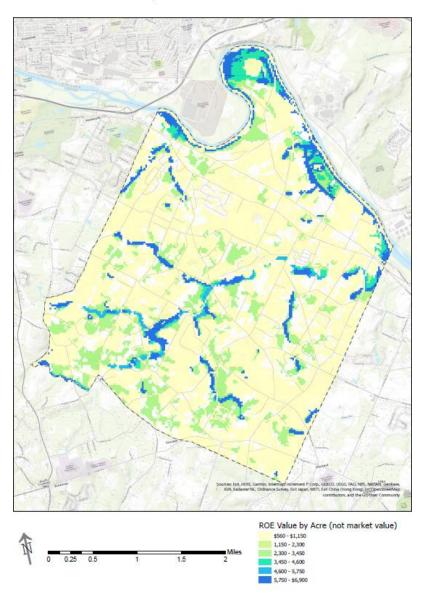
If East Coventry Township expects to have a sustainable economy, a connected pattern of forests and wetlands needs to be protected and managed. This includes at a minimum:

- 1. Map the relative financial values of natural system services and develop strategies to maintain, restore and enhance them.
- 2. Restore riparian areas where necessary. 100foot wide buffers are the most effective. Headwater protection is critical.
- Retain as much pre-existing, natural landscape as possible during any new construction. Pass a native plant ordinance to ensure all future development primarily uses native plant species.
- 4. Protect highly valued ROE areas that are vulnerable to disruption.

- 5. Protect and restore riparian buffers and wetlands from disturbance and connect and restore open space corridors.
- 6. Connect larger forests where possible, with riparian corridors or upland wooded corridors.
- 7. Expand natural habitat by developing Green Ribbon Landscapes along riparian areas and around parks, trails, and natural preserves.

## Map 1. ROE Values for East Coventry Township

## East Coventry - Return on Environment



# 02. WHY ROE?

ROE informs decisions on land use, tourism, infrastructure, economic development, and recreation.

# Article I, Section 27 of the Pennsylvania Constitution provides as follows:

"The people have a right to clean air, pure water, and to the preservation of the natural, scenic, historic and aesthetic values of the environment. Pennsylvania's public natural resources are the common property of all the people, including generations yet to come. As trustee of these resources, the Commonwealth shall conserve and maintain them for the benefit of all the people."

Sprawl, forest fragmentation, stormwater and flooding, water pollution, and invasive plants have been consistent, unsolved problems for more than 60 years.

Just as return on investment tools are important to assess the value of investment decisions, we now have a way to estimate the Return on Environment.

ROE explains conservation in a language that is easy to understand, and which can immediately be used in decision making. It also connects nature to a community's quality of life and welfare, while quantifying nature's significant benefits.

ROE can help businesses, policy makers and residents make informed decisions on land use, infrastructure, economic development, recreation, and tourism.

To ensure responsible stewardship of the environment, every resource-based decision process should begin with a clear understanding of East Coventry Township's Return on Environment.

The steering committees for the ROE studies in Carbon, Perry and Dauphin Counties noted that placing a dollar value on natural system services would help solve 70% to 100% of short and long-term environmental problems associated with sprawl, stormwater, flooding, water quality, and habitat loss.

# The Benefits of Return on Environment Valuations

- Explain nature's complex system in a simple, easy-to-understand concept, accessible to a wide range of audiences.
- 2. Dollars convey a level of significance or priority to allow for better trade-off analysis.
- Dollars, as a financial measure, underscore nature's connection to our quality of life, health, cost of living, economy, and sense of place.
- Monetary estimates of the value of natural system services can be applied within decision frameworks related to land use, tourism, and economic development.
- Discussion of natural system services and their values engages key stakeholders in an educational process that can help organizations execute their missions.

Although any numeric model will engender healthy skepticism, the discussion about nature's value puts this issue on the table in full view, so policy makers and residents are aware of nature's relative significance and its connection to our quality of life, health, cost of living, sense of place, and the economy.

"We can't solve problems by using the same kind of thinking we used when we created them." Albert Einstein

## 03. SENSE OF PLACE

A quiet, rural oasis with clean water, beautiful vistas and natural areas is facing the winds of change.

East Coventry Township is a "little out of the way place" located in the rolling terrain of northern Chester County. For over 300 years, nature has provided the resources needed for the township to thrive and prosper. The 10.66 square miles of green rolling hills, forests, streams, agricultural fields, and scenic vistas lie in the Pigeon Creek and the Schuylkill River Watersheds. Nature's amenities have been part of the township's heritage, culture, and sense of place ever since it was settled. Nature is part of East Coventry Township's quality of life, health, cost of living, and economy.

The township is proud of its rich history. Fricks Lock Historic District and the River Bend Farm are listed on the National Registry of Historic Sites.

People love to live here because of the greenery and beauty, things to do, community spirit and rural values. The crime rate is low, and the people are friendly.

East Coventry Township's bucolic landscape offers an abundance of outdoor activities from hunting and fishing to hiking, bicycling and horseback riding.

The township's estimated population is 6,761 people and grew by 1.9% from 2010 to 2018 creating some benefits, as well as major challenges. <sup>10</sup>

Natural surroundings inspire residents to spend more time outdoors, and outdoor recreation is a big part of their quality of life and health. The many outdoor amenities and open spaces in the township inspire outdoor recreation. Residents have indicated an overwhelming desire to keep

Keystone Conservation Trust, August 2020

their township as rural as possible. The Board of Supervisors and its supporting commissions and councils are committed to that goal. They are taking steps to update their local ordinances to reflect these values, using land use techniques like cluster zoning.

Looking forward, the township will continue to focus on open space preservation, fiscal growth and infrastructure while protecting water quality, woodlands, streams, and the agricultural economy.

# 04. ECO-PRICING

What have governments and people been willing to pay for the services that nature provides free of charge?

The value placed on nature's services is not intrinsic, but rather a value that government, businesses, and individuals have been willing to pay for these services once nature has been disrupted or destroyed. In this way, the full cost of habitat loss or retention is understood, and communities can begin to see nature's services as financial assets to be managed.

Eco-pricing is the process used to determine the price people and government have paid to maintain or restore natural system services once they are disrupted or destroyed.

The eco-price method documents instances where society has paid for an increase in nature's services, avoided their loss, or restored damages to those services. For example, many restoration practices are focused on reducing the amount of nitrogen entering waterways. The cost of paying for this remediation is expressed in terms of \$/pound of nitrogen removed.

Natural systems, such as wetlands, forests, and riparian areas, remove nitrogen naturally at

varying rates on an annual basis. Using the average cost of nitrogen reduction practices, an annual eco-price benefit can be calculated for each natural system. <sup>11</sup>

Building on previous valuation studies and using standard economic analysis techniques, this study estimated the financial value of natural system services to East Coventry Township. Data for these estimates were provided by the Pennsylvania Fish and Boat Commission, Pennsylvania Game Commission, Pennsylvania Bureau of Forestry, PA DCNR and the Maryland Department of Natural Resources. For more information on eco-pricing see

https://kittatinnyridge.org/explore/roe/

# 05. BIOLOGICAL DIVERSITY IS CRITICAL TO OUR SURVIVAL

Biological diversity is central to maximizing nature's ecological and financial value.

We live in the Eastern Deciduous Forest Biome. The soils and climate of this region have been growing trees for 14,000 years, since the last Ice Age. In Pennsylvania, biological diversity is the sum of all plants, animals, and insects that live in a forest environment. Native plants are the foundation for all life and control local biodiversity.

Nature helps drive natural system services like photosynthesis, pest control, pollination, erosion control, soil formation, water purification, and the generation of oxygen and clean air. Additionally, native plants support 29 times more biodiversity than non-native plants. <sup>12</sup>

#### FIGURE 2.

## East Coventry Township's Annual Benefits from Forests (millions)

\$3.2

Habitat

\$.19

**Pollination** 

\$.2

**Biological Control** 

\$.1

**Carbon Sequestration** 

\$.27

**Air Pollutant Removal** 

Natural system services work 24 hours a day, 365 days a year. Forests provide source water protection to keep groundwater and streams clean. Every dollar spent on planting and caring for a community tree yields benefits that are seven times that investment. <sup>13</sup> In many instances, nature can outperform engineered solutions to environmental problems. <sup>14</sup>

The major causes of biodiversity loss are forest fragmentation and non-native, invasive plants. Habitat size, shape, and topography all play a role in sustaining biodiversity. <sup>15,16</sup> Connecting and expanding habitat size creates healthy and resilient biological systems that boost the performance of natural system services. <sup>17</sup>

Forests over 500 acres provide the habitat size necessary for breeding populations of songbirds like Scarlet Tanager, Wood Thrush and Louisiana Water Thrush. <sup>18</sup> Currently, 500 acre forests do not exist in the township.

The Louisiana Waterthrush (Parkesia motacilla) breeds in eastern North America and winters in the West Indies and Central America. The Louisiana Waterthrush is a biological indicator

of water quality. The Pennsylvania Game Commission formally recognized the Louisiana Waterthrush as a "Species of Greatest Conservation Need" in its Wildlife Action Plan, and as an indicator of high-quality forested headwaters in the state. Similarly, the National Park Service employed the Waterthrush as a "vital sign" of stream ecosystem integrity across its entire Eastern Rivers and Mountain Network. Its presence is a strong indicator of good water quality.

Forests over 250 acres are breeding sites for some songbirds. Small forests under 250 acres are nesting sites for many species of birds and wildlife. The forests in the township generally fall into this category.



Forests over 750 acres provide the habitat size necessary for breeding populations of raptors like eagles and hawks. 19 No forests of this size currently exist in the township.

East Coventry Township's primary habitats are riparian areas, and large forests outside the township. The breeding grounds for birds and wildlife that frequent East Coventry Township are outside the township in French Creek and Evansburg State Parks.

Keystone Conservation Trust, August 2020

#### **Tips for managing forests:**

- 1. Protect forests. The larger the forest, the better.
- 2. Protect round forests versus linear forests. This provides habitat for indigenous species in the forest core.
- 3. Connect forests with riparian or upland corridors, allowing for movement of species and genetic drift.
- 4. Leave dead trees for habitat.

Table 1 explains The Pennsylvania Wildlife Action Plan's list of species in conservation need in East Coventry Township. 19 The ROE mapping in this study correlated very well with the PA Wildlife Action Plan.

#### TABLE 1.

### **Species in Conservation Need in**

East Coventry Township

Willow Flycatcher

(Empidonax traillii)

**Purple Martin** 

(Progne subis)

**Wood Thrush** 

(Hylocichla mustelina)

**Gray Catbird** 

(Dumetella carolinensis)

Louisiana Waterthrush

(Parkesia motacilla)

**Scarlet Tanager** 

(Piranga olivacea)

Northern

**Field Sparrow** 

(Spizella pusilla)

**Grasshopper Sparrow** 

(Ammodramus savannarum)

# 06. WE NEED TO KEEP WATER **CLEAN AT THE SOURCE**

Every 10% increase in forest cover in a watershed decreases water treatment costs by 20%. 21

FIGURE 3.

**East Coventry Township's Annual Water Resource Benefits (millions)** 

\$1.8

**Stormwater & Flood Control** 

\$.72

**Water Supply** 

\$1.7

**Nutrient Absorption** 

\$.99

**Aquatic Resources** 

\$.24

**Erosion Control** 

#### **Riparian Buffers**

East Coventry Township is divided between the Pigeon Creek and Schuylkill River Watersheds. while French and Pickering are tributaries of the larger Schuylkill Watershed. The streams in this watershed are designated as High Quality (HQ) and support a diversity of aquatic life.

The land adjacent to streams is called a riparian buffer. Riparian buffers, particularly when forested, effectively prevent non-source pollutants from degrading these resources. Scientific research documents that undisturbed, vegetated buffers provide extensive water

quality and other environmental benefits. Failure to protect riparian buffers results in water quality degradation, increased flooding, and damage to the ecosystem.

How we manage the land around streams directly affects their health for better or worse. New research shows an even higher ecological value for riparian buffers in headwaters, or firstorder streams, that should be protected from disturbance or degradation. Headwater streams are primary food/fuel production areas and are essential to the health of the entire aquatic system. 22

Riparian buffers, particularly forested buffers, provide the following documented conservation benefits:

- Prevent stream bank erosion
- Protect natural stream morphology (i.e., broad meanders with maximum stream bottom habitat)
- Remove excess nitrogen, phosphorus and sediment from surface water runoff
- Reduce downstream flooding
- Provide thermal protection to adjoining streams, wetlands, and water bodies
- Infiltrate rainwater thereby preventing flooding and providing clean water to streams at a consistent temperature of 55 degrees Fahrenheit, the temperature most suitable for aquatic life
- Provide food and habitat for wildlife
- Provide food and habitat for fish and amphibians
- Form corridors for habitat conservation and greenways and protect associated wetlands 23

Map 3 shows East Coventry Township's riparian areas, and high value streams, as well as headwaters (first order streams) and stream designation.

Streams in red dashes are impaired. Streams are impaired due to a variety of sources and causes, such as "agriculture" (source) and "nutrients" (cause) or "urban runoff/storm Keystone Conservation Trust, August 2020

sewers" (source) with "siltation" (cause). The same stream segment may be impaired by more than one cause, so a stream segment may be listed by Pennsylvania Department of Environmental protection multiple times.

An impaired waterbody means that the overall aquatic community (fish, macroinvertebrates, plants, and algae) is not healthy and there are pollutants or pollution needs to be minimized or eliminated to return the waterbody to a healthy condition. 23

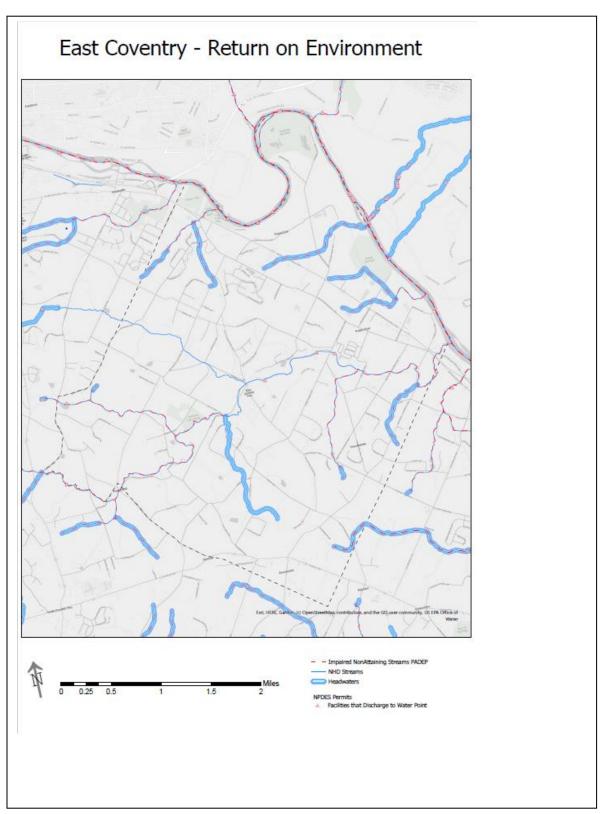
Headwater streams are critical repositories of biodiversity, especially aquatic insects (macro invertebrates), which play such a vital role in aquatic eco-systems and the in-stream processing of aquatic habitat.

Forested riparian buffers in headwaters (first-order streams) generate high levels of organic matter which inputs directly from land into the water. This, in turn, maximizes instream processing functions providing the "fuel" needed for downstream energy and nutrient processing.

First order streams are part of a scientific stream classification system. They are the smallest of the world's streams and consist of small tributaries. These are the streams that flow into and "feed" larger streams but do not normally have any water flowing into them. First and second order streams generally form on steep slopes and flow quickly until they slow down and meet the next order waterway. These areas should be protected from disturbance or degradation. 24

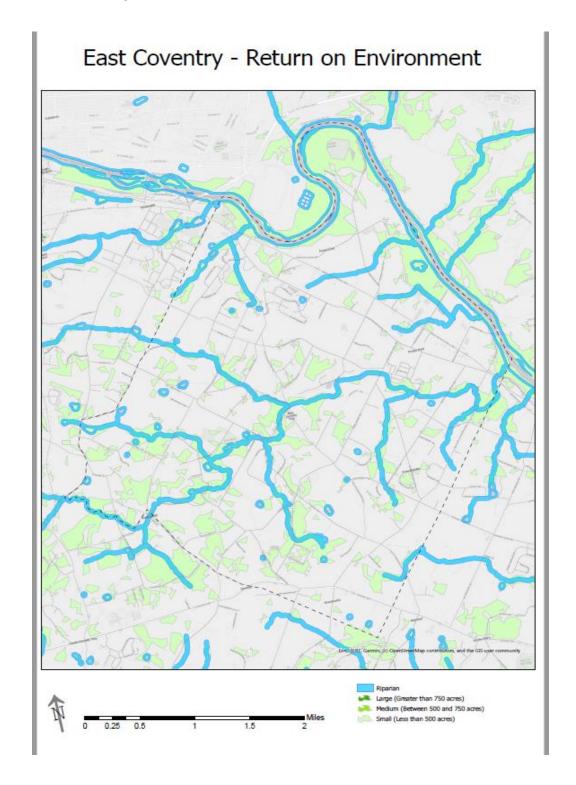
Stroud Water Research Center, an independent, 501(c)(3), not-for-profit organization that seeks to advance knowledge and stewardship of freshwater systems, has demonstrated that the aquatic insect community is remarkably abundant in headwaters zones, which contributes greatly to downstream stream energy and nutrient processing. In-stream

MAP 3. Headwaters and Impaired Streams



Keystone Conservation Trust, August 2020

MAP 4. Riparian Areas and Headwaters




maximum fuel is provided in a variety of ways in these headwater streams, from algae, aquatic mosses, rooted aquatic plants, trees, understory shrubs, and other herbaceous vegetation. 25

Forested riparian buffers also provide important habitat and wildlife corridors for mammals and birds. Trees and shrubs with deep root systems hold the soil and resist stream bank erosion.

Riparian buffers also act as shock absorbers that diffuse the energy of floodwaters, thus reducing damage downstream. Trees cast a shade that cools the water, reduces the growth of algae, and improves fish habitat. <sup>26</sup>

Map 4 shows the riparian areas in East Coventry Township. When crafting effective riparian buffer ordinances, buffer width is important. Recommended minimum width depends, to some extent, on which benefits or eco-services are deemed important to protect, although virtually all sources acknowledge that the wider the buffer, the better the eco-services performance. Functions and recommended width studies have been summarized for riparian zones in *Table 2.* <sup>27</sup>

Map 5 shows the current protected parcels in East Coventry Township and the Green Ribbon Landscape pattern. Many of the remaining forests have been protected, but there is much to do regarding restoring headwaters and riparian areas.

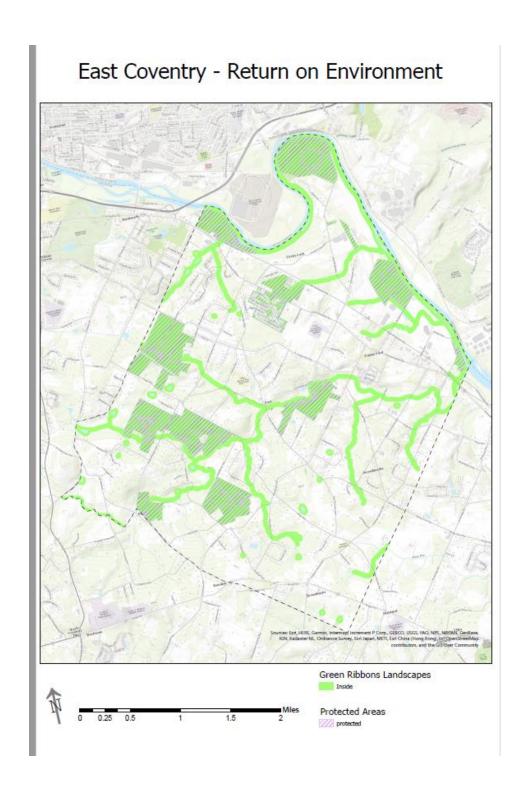


Erosion/Sediment Control: 30 to 98 feet Water Quality: 49 to 164 feet **Nutrients** Pesticides 49 to 328 feet *Bio-contaminants (fecal, etc.)* 30 feet or more Aquatic Habitat: Wildlife 33 to 164 feet Litter/Debris 50 to 100 feet *Temperature* 30 to 230 feet Terrestrial Habitat: 150 to 330 feet

## \$2.3 million per year

**ROE** values currently provided by East Coventry Township's existing 100-footwide riparian buffer.

*MAP 5*. East Coventry Township's Riparian Areas and Green Ribbon Landscapes



Many of the riparian buffers in the township need to be restored to maintain a healthy environment and protect these important streams. Map 5 shows the areas that have the greatest ROE value and are vulnerable.

### Tips for a Riparian Buffer:

- 1. Begin a "no mow or no graze zone" along stream banks. An ideal buffer is 100 feet wide. The wider, the better.
- 2. Plant trees and shrubs in the buffer zone. They provide many long-lasting benefits and can be inexpensive to establish and maintain. Start with shrubs. They give a buffer a quick start and many reach full size in just a few years.
- 3. Maintained slopes of streambanks should approach 1-foot of rise over a 4-foot length where possible, to eliminate bank erosion and increase surface area.
- 4. Limit lawns near the water. Do not use herbicides in the buffer zone.
- 5. Stop animals from grazing in the streams. Fencing is sometimes needed.

## Green Ribbon Landscapes

The most effective way to realize the full value of natural system services is to connect larger, native forests and grassland habitats with green corridors. These landscape patterns are called Green Ribbon Landscapes (GRLs). GRLs are the highest value ROE areas and are the backbone for biological diversity and a healthy environment and sustainable economy. This connectivity can potentially moderate some of the worst effects of habitat fragmentation and severe weather effects by promoting connectivity of habitats and wide-ranging biodiversity. <sup>28</sup> Map 5, shows East Coventry Township's Green Ribbon Landscapes. Restoring and maintaining connected, healthy riparian areas, headwaters, wetlands, and larger upland habitats expands ROE and biological

Keystone Conservation Trust, August 2020

diversity. GRL is a voluntary approach to help residents understand how important these areas are. A GRL is a linear, 300-foot setback that expands ROE along parks, trails, preserves, riparian areas, and large forests (over 200 acres). The 300-foot distance protects the core forest from light that enables invasive species. Invasive species often out compete native species and destroy native habitat. 300 feet is the distance that light can penetrate a forest edge due to sun angles. Planting 60% canopy cover and 60% native plants within the 300-foot setback helps protect the core forest and biological diversity. These plantings can be done in parks, preserves, riparian areas and on trails and private land. 29

Eighty-four percent of land in Pennsylvania is privately owned. To be able to have an impact, particularly in high ROE areas, homeowners need to practice good stewardship on their property and plant 60% in canopy cover and 60% in native plants (refer to the Green Ribbon Map to note priority areas for backyard stewardship). 30

# 07. OUTDOOR RECREATION AND REDUCED HEALTH CARE **COSTS**

Demand for outdoor recreation is increasing.

The outdoor recreation industry is strong and growing, generating \$646 billion annually in the United States. By comparison, gasoline and other fuels yield \$354 billion annually.31

According to the Outdoor Industry's Pennsylvania Fact Sheet, Pennsylvania residents spend over \$29.1 billion annually on outdoor recreation. 32 This includes many sports events, driving for pleasure, and golf. Outdoor recreation sustains as many jobs in Pennsylvania as the natural gas industry. 33

East Coventry Township's ROE study only focuses on outdoor recreation activities of residents that enhance their quality of life without disturbing or destroying the environment.

Thirty-one percent of Pennsylvanians surveyed during the DCNR 2014 Outdoor Recreation Participation Survey of Pennsylvania said they planned to spend more time outdoors. 34

About half of the region's baby boomers plan to increase their outdoor activity, compared to 25% of their older counterparts. By 2025, millennials will make up 75% of the workforce, and these young professionals enjoy the outdoors and seek healthy and adventurous lifestyles. 35

Nature provides the venues for outdoor activities, free-of-charge. Table 3 shows the direct recreation economic impacts for East Coventry Township in two scenarios.

#### \$3.3 to 6.6 million

#### **Outdoor recreation annual revenues**

The Low Scenario is the lowest possible participation and spending on recreation in the township. The Expected Scenario is based on participation and spending rates from the opinions of regional vendors and recreation enthusiasts.

The trend for current residents is to spend more time outdoors, and this is expected to continue with future growth.

A 2018 report by the Outdoor Industry Association found that the following outdoor activities have been increasing:

- paddle sports
- mountain biking
- cross-country skiing
- day hiking

Keystone Conservation Trust, August 2020

- bird watching
- bicycling

TABLE 3.

## East Coventry Township's **Recreation Direct Economic Impact**

	Low	Expected
Nature Study	\$25,558	\$57,505
Hiking	\$141,988	\$223,124
Walking	\$105,152	\$326,167
Camping	\$182,556	\$334,686
Kayaking	\$29,817	\$354,970
Mountain Biking	\$424,899	\$424,899
Bicycling	\$365,112	\$486,816
Fishing	\$456,390	\$517,242
Birding/Bird		
Watching	\$583,926	\$583,926
Wildlife Watching	\$218,662	\$624,747
Hunting	\$557,404	\$734,484
Jogging/Running	\$129,209	\$958,419
Horseback Riding	\$52,738	\$1,014,200
TOTAL	\$3,273,412	\$6,641,184

<sup>\*</sup>These estimates are based on 75% outdoor recreation participation.

Local outdoor recreation experts add fishing, running, and nature study to the list. 36

Many people participate in more than one outdoor activity. They also participate on different lands, from farmers' fields, to trout streams, roads, white water areas and so on. The Chester County ROE Study estimated that people spend \$656 per household, per year recreating on protected lands. 37

Numerous studies have shown that easy access to outdoor recreation inspires more people to exercise. The more they exercise, the healthier they are, with less money spent on health care costs. 38

East Coventry Township's health care savings were derived by applying DCNR outdoor

exercise participation rates to the conclusions of four recent studies.

### \$3.3 million annually

Dollars saved each year from reduced health care costs by men and women over 19 years of age in **East Coventry Township.** 

The EPA and other public health organizations have long acknowledged the link between water and air quality, and human health. There are social and health benefits related to the proximity of people to nature, parks, walking trails and biking trails—both in the form of physical exercise and mental stress relief. 39 Forests outside of urban areas significantly contribute to improved human health in urban areas. These health benefits have the potential to provide significant cost savings in health expenditures. People who exercise regularly and seek stress relief are generally healthier, have fewer insurance claims and spend less time in hospitals, thus their societal health care costs are lower. 40

While paid fitness clubs and prescription exercise are valuable, individuals generally remain actively involved for just a short period of time, often three to six months. 41

People over 19 years of age who exercise two or more times a week save \$1,425 per year in health care costs annually. 42,43 Adults who exercise one day per week save \$713 dollars each year on health care costs. 44,45

# 08. PROPERTY VALUE

Homeowners are willing to pay a premium to live near protected open space.

Chester County, Pennsylvania's Return on Environment Study: The Economic Value of Protected Open Space in Chester, County Pennsylvania clearly shows that homeowners are willing to pay a premium to live near protected open space.

Results indicated that proximity to protected open space contributes a significant positive impact to residential property values. 46 As a result, the existing protected open space in Chester County adds to the overall value of its housing stock. This increased wealth is captured by citizens through higher sale values of homes near protected open space. This generates increased government revenues via larger property tax collections and greater transfer taxes at time of sale.

The Chester County report analyzed approximately 98,000 home sales in Chester County from 1981-2017 to estimate the effect of protected open space on residential property values and the attendant fiscal impacts.

The closer a home is to protected open space, the more value it captures. Approximately 3.6% of the value of a home located between 0 and 1/4 mile of protected open space can be attributed to its proximity to that protected open space. 47

The increase in value for homes ¼ mile to ½ mile away is about 2.3%. When added together, the increments of value that homes within 1/2 mile of Chester County's protected open space captured as a result of their proximity to protected open space totaled \$1.65 billion. 48

In other words, if all the protected open space in Chester County were eliminated, the total value of the housing stock would decrease by \$1.65 billion. For homes within ½ mile of protected open space, this represents an average property value increase of almost \$11,380 and nearly \$13,120 for homes within 1/4 mile of protected open space. 49

The increased value of homes within a ½ mile radius of protected open space also increases the amount of property and transfer taxes paid to county and municipal governments and to school districts. County-wide, the additional property tax revenues total \$27.4 million per year for homes within ½ mile of protected open space. 50

A similar, but less rigorous approach was used for Dauphin, Lehigh, and Northampton Counties and showed that the value of homes within a 1/4 mile of open space varied, depending on the land use setting. 51

- Lakes 22% increase
- Urban areas 15% increase
- Suburban areas 10% increase
- Rural areas less than 1% increase



Derry Family Homestead.

# **NATURE PROVIDES A COMPETITIVE ADVANTAGE**

ROE financial data supports a businesslike approach to economic development, infrastructure, water management, tourism, and land use planning.

East Coventry Township's open spaces supply clean water, critical wildlife habitat, flood protection, stormwater management, and significant recreation and tourism opportunities. By understanding nature's financial value, East Coventry Township is better equipped to strike an effective balance between protection of natural systems and supporting smart growth.

#### Nature's Competitive Advantages:

- Every company with a discharge permit is dependent on clean water.
- Pure, naturally filtered water is critical to bottling, pharmaceutical, and technology companies in their business processes.
- Many businesses today want employees to have healthy lifestyles because active employees are happier, more creative, more productive, and miss less work. 52

Two of the fastest-growing sectors of the economy are retirees and people working in knowledge-based industries. Increasingly, they are selecting communities with protected land and natural amenities when determining where to make their home. 53

Since 1990, 90% of new jobs with good salaries are in the service sector. Many of these are flexible, able to locate anywhere. 54

The quality of the environment impacts business location, attracts investment, stimulates tourism and recreation sectors, and attracts wealth. 55

# 10. CREATING A SUSTAINABLE **ENVIRONMENT AND ECONOMY**

The first rule of ecology is that everything is connected to everything else. Whatever we do to natural habitats—good or bad, big or small ripples through the economy.

The 2014 National Climate Assessment notes the effects of climate change in regions around the United States. Depending on the region, effects can include more and stronger storms, more drought, more frequent, extreme-heat events, rising sea levels, and more flooding. Townships that protect riparian corridors are expected to be more resilient to the anticipated effects of climate change.

Expenses associated with recovery from extreme weather impacts increased by a factor of six between 1997 and 2007. The most efficient way to avoid excessive future costs is to increase the flexibility of ecosystems now so that they may function and retain resiliency under a wider range of climatic conditions. 56 It is essential to understand the changes projected for Pennsylvania when planning land use.

Land use decisions are, by far, the greatest opportunity to create ecological and financial change. Preventing impairments to natural systems protects the services that they provide. This has economic benefits for communities and prevents expensive replacement and restoration costs.

Growth should be economically sound and enhance community culture and values. New development proposals do not include an estimate of their impact on stormwater, flooding, forest fragmentation or wetlands. Officials need information on the full cost of new development including revenues, cost of Keystone Conservation Trust, August 2020

services, like maintaining roads and schools, and the loss of ROE. This ensures financial value for the entire community and those who live nearby and downstream.

The most effective way to realize the full value of natural system services is to connect larger, native forest and grassland habitats with green corridors. Maintaining connected, healthy riparian areas, headwaters, wetlands, and larger upland habitats—as well as parks, trails, wooded public property, and areas protected as open space—creates a supporting network of biological sustainability and better enables a community's ability to adapt to climate change, and provides long-term financial benefits. This connectivity can potentially moderate some of the worst effects of habitat fragmentation and promote wide-ranging biodiversity. 57

The Green Ribbon Landscape map (Map 5) shows the patterns of habitat connectivity needed to have a sustainable environment and economy by connecting riparian areas and forests.

## Tips for creating a sustainable environment and economy

- 1. Form an Environmental Advisory Council.
- 2. Protect water quality at its source in headwaters and wetlands, and along riparian areas.
- 3. Protect regional, sub-regional, and local wildlife corridors using the Green Ribbon Landscape approach.
- 4. Remove invasive plants and minimize disturbance on edges and clearings.
- 5. Remove obsolete dams to improve water quality and aquatic habitats.
- Minimize impervious surfaces and limit turf grass to areas essential for recreation.
- 7. Practice good stewardship and incentivize the use of native plants in the landscaped areas surrounding parks, preserves, riparian areas, and trails.

# 11. WE CAN'T AFFORD NOT TO PROTECT OPEN SPACE

The loss of open space costs us more than we know. We are only beginning to understand the significance of nature's financial values.

A strong regional economy requires a healthy natural environment and plenty of open space combined with sound land-use planning. Many communities are a patchwork of small open space areas and stream corridors.

If the economy of East Coventry Township is to remain strong, environmental stewardship must become a community responsibility. Municipal officials, policymakers, business leaders, and local citizens need to work together to examine current policies and ensure sustainable environmental practices. Only then can East Coventry Township build the foundation for a vibrant, balanced economy and a healthy, desirable community for current residents and future generations.

Today, East Coventry Township must do more to quantify the financial benefits provided by nature and link those values directly to the community's well-being. For example, a natural resource inventory does not explain the financial consequences of losing a habitat or species. Development proposals might not estimate the cumulative impact on stormwater, flooding or loss of wetland functions.

Communities that understand the value of nature have a better chance of striking an effective balance between maintaining connected, resilient open spaces and supporting smart growth. This includes arresting the decline in habitats and species and the degradation of landscapes. The strategy will help improve the quality of the natural Keystone Conservation Trust, August 2020

environment and sustain the economy in East Coventry Township, moving to a net gain in the value of both. Map 5 shows the areas that are already protected in East Coventry Township and the Green Ribbon Landscapes.

# 12. PUTTING RETURN ON **ENVIRONMENT STUDIES TO WORK**

A blueprint for action

Growth can fragment habitat and impact natural systems by causing water pollution, flooding, and stream bank erosion. With less open space remaining, the size, quality, location, and connectivity of that remaining open space becomes critical in determining residents' future quality of life, health, and cost of living.

The first step in putting ROE studies to work is articulating the ways in which open space provides natural system services. Placing a dollar value on different land cover types helps decision makers understand what is critical to the environment and the economy and what lands can be developed. Mapping the pattern of connected habitat identifies what is needed to sustain the environmental and economic benefits.

Map 6 shows the ROE values and the areas already protected along with the areas vulnerable to future development. This map provides an excellent roadmap for many planning activities since it identifies priority areas for attention.

#### All Stakeholders Play a Part

Environmental stewardship must become part of East Coventry Township's everyday culture. Strong alignment between residents, planners, nonprofits, land trusts, businesses, and policy makers is essential for the township to continue to thrive. Utilizing the ROE process can help ensure this commitment to collective responsibility.

- Include ROE in decision-making. Begin every land-use, economic development, tourism, and recreation-planning process with a clear understanding of the financial value of nature's current assets.
- Include ROE data in your comprehensive plan, zoning and site-plan review.
- Form an Environmental Advisory Council.
- Map the relative financial values of natural system services and develop strategies to maintain, restore and enhance them.
- Expand natural habitat by developing Green Ribbon Landscapes along riparian areas and around parks, trails, and natural preserves.
- Restore riparian areas where necessary.
- Determine if highly valued areas are vulnerable to disruption.
- Protect and restore riparian buffers and wetlands from disturbance and connect and restore open space corridors.
- Retain as much pre-existing, natural landscape as possible during any new construction.
- Estimate the financial savings each year when Riparian Buffers and Official Maps are in place.
- Teach the principles of good stewardship to landowners. Create good habitat and use native plants in your own backyard.
- Teach your park maintenance staff how to naturalize parks. Involve schools. Initiate environmental education programs with multidisciplinary applications that will help students appreciate the value of nature.

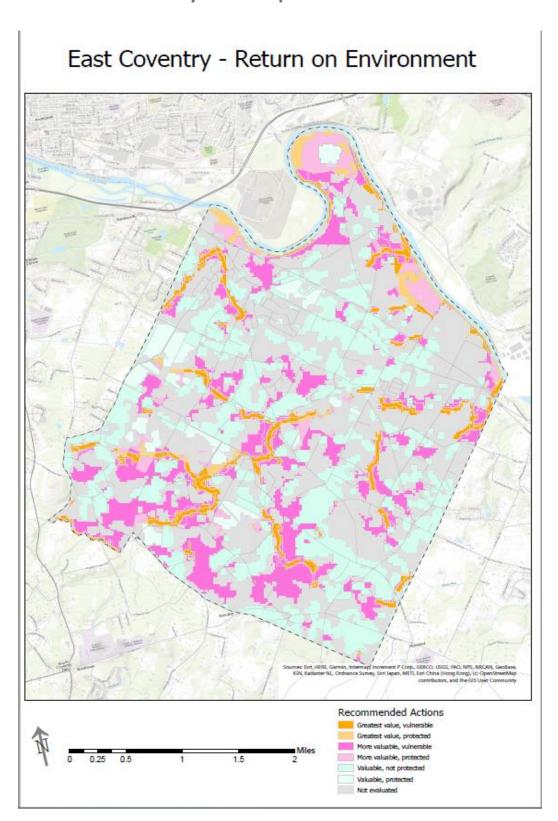
Maintaining connected, healthy riparian areas, headwaters, wetlands, larger uplands and habitats provides for a sustainable environment and local economy.

Staff at the Keystone Conservation Trust and Audubon Pennsylvania have worked with many county and municipal organizations, as well as resident groups, on a variety of tools and programs that bring ROE into the decision and action process, including the following:

- Staff at Audubon PA have worked with communities, that have completed their ROE Report, by holding events such their Plants for Birds course or offering Bird-Friendly Bloom retail programs for interested inhabitants to increase vital habitat in residential and common open space areas.
- The Keystone Conservation Trust has worked with communities to complete natural resource and land use studies based on ROE strategies outlined in their reports. These studies provide the foundation and information the communities use to amend their comprehensive plans, ordinances, or open space plans to achieve the chosen strategies.
- Staff have added additional capabilities to the online mapping applications that provide valuable ROE-based site evaluations. The evaluations provide an efficient way to identify features to support local planning decisions. Additional work is underway to add a scenario building the current ROE status of a specific property. The evaluation also provides a detailed report that identifies numerous site conditions such as soil types, wetlands, floodplain, steep slope, woodlands, riparian area, land use, habitat, zoning, easements and other capability to the online application providing a way for users to evaluate alternative preservation or land use proposals.

The East Coventry Return on Environment Report provides an abundance of useful information and strategies that can already support many Township and residents' initiatives. As noted in the earlier sections it can also open up opportunities for additional voluntary programs, serve as a foundation for local plan and ordinance refinements, or spur interest in obtaining tools that Township staff, residents or others can use to get additional information. Representative from Audubon PA or the Keystone Conservation Trust will be glad to answer any questions you might have about their experiences in working with others on any of these additional activities.

MAP 6. East Coventry Township's ROE Recommended Actions



## **References**

- U.S. Environmental Protection Agency. 2012. The Economic Benefits of Protecting Healthy Watersheds. EPA: 841- N-12-004, 1.
- Clarion Associates, Inc. 2000. Cost of Sprawl Pennsylvania. Prepared for 10,000 Friends of Pennsylvania and Sponsoring
- 3. Timothy W. Kelsey, 1998. Calculating a Cost of Community Services Ratio for Pennsylvania Communities. The Pennsylvania State University.
- Kenneth V. Rosenberg et al. 2019. Decline of the North American avifauna. Science 19 eaaw1313
- 5. Wilsey, C, B Bateman, L Taylor, JX Wu, G LeBaron, R Shepherd, C Koseff, S Friedman, R Stone. Survival by Degrees: 389 Bird Species on the Brink. National Audubon Society: New York.
- Kenneth V. Rosenberg et al. 2019. Decline of the North American avifauna. Science 19 eaaw1313
- 7. IBID.
- 8. Doug Tallamy. 2007. Bringing Nature Home. Timber Press.
- Karen Nocella, 2020. Personal communication
- 10. Census Quick Facts, East Coventry Township
- 11. Elliott Campbell, Maryland Department of Natural Resources.
- 12. Doug Tallamy. 2007. Bringing Nature Home. Timber Press.
- 13. KeystoneFund.org . Fact Sheet.
- 14. U.S. Environmental Protection Agency. 2012. The Economic Benefits of Protecting Healthy Watersheds. EPA: 841- N-12-004, 1.
- 15. Jones, C., J. McCann, and S. McConville. 2000. A Guide to the Conservation of Forest Interior Dwelling Birds in the Chesapeake Bay Critical Area. Chesapeake Bay Critical Area Commission, Annapolis, MD. 63 pp.
- 16. Rosenberg, K.V., R.S. Hames, R.W. Rohrbaugh, Jr., S. Barker Swarthout, J.D. Lowe & A.A. Dhondt. 2003. A Land Manager's Guide to Improving Habitat for Forest Thrush.
- 17. https://www.dcnr.pa.gov/Conservation/Biodiversity/Pages/defaul t.aspx
- Pennsylvania Game Commission 2018. Wildlife Action Plan 18.
- Laurie Goodrich.2017. Hawk Mountain Director of Long-Term Monitoring.
- 20. http://content.yardmap.org/learn/habitat-connection/
- 21. Ernst, Caryn. 2004. Protecting the Source. Land Conservation and the Future of America's Drinking Water. The Trust for Public Land and the American Water Works Association. San Francisco, CA.
- 22. Kaplan, L.A., T.L. Bott, J.K. Jackson, J.D. Newbold, and B.W. Sweeney. 2008. Protecting headwaters: scientific basis for safeguarding stream and river ecosystems. Research synthesis from Stroud Water Research Center, Avondale, Pennsylvania.
- 24. U.S. Environmental Protection Agency. 2012. The Economic Benefits of Protecting Healthy Watersheds. EPA: 841- N-12-004, 1.
- 25. Sweeney, Bernard W. and J. Dennis Newbold. 2014. "Streamside Forest Buffer Width Needed to Protect Stream Water Quality, Habitat, and Organisms: A Literature Review." Journal of the American Water Resources Association 50:560-584.
- 27. Ellen Hawes and Markelle Smith. 2005, Yale School of Forestry.
- 28. http://content.yardmap.org/learn/habitat-connection/
- Rogers, John. 2016. Money Can Grow on Trees. Pennsylvania Recreation and Parks Magazine, December
- 30. https://www.summitpost.org/public-and-private-landpercentages-by-us-states/186111
- 31. Outdoor Recreation Industry. 2018 Annual Report.
- 32. Outdoor Recreation Industry. 2018 Pennsylvania Report.

- 34. Pennsylvania Department of Conservation and Natural Resources. 2014 Outdoor Recreation Participation Survey.
- 35. Pechar, E. 2014. Sustainable Millennials. Sense & Sustainability.
- 36. Bass Pro Shop Interview. 2016.
- Chester County, 2019. Return on Environment Study: The Economic Value of Protected Open Space in Chester County, Pennsylvania.
- U.S Center for Disease Control and Prevention. 2016. Inadequate Physical Activity and Health Care Expenditures in the United States. https://www.cdc.gov/nccdphp/dnpao/docs/carlsonphysical-activity-and-healthcare-expenditures-final-508tagged.pdf
- 40. IBID.
- https://www.diabetesselfmanagement.com/blog/outdoor-vs-41. indoor-exercise/
- 42. Holohan, E. 2012. "Fitness in middle age lowers medical costs later." HealthDay. Available from lowers-medical-costs-later-study http://consumer.healthday.com/fitness-information-14/gumhealth-news-253/fitness-in-middle-age.
- Rosenberger, R. S., Y. Sneh, T. T. Phipps, and R. Gurvitch.
- "A Spatial Analysis of Linkages between Health Care
- 45. Expenditures, Physical Inactivity, Obesity, and Recreation
- Chester County, 2019. Return on Environment Study: The Economic Value of Protected Open Space in Chester County, Pennsylvania.
- 47. IBID.
- 48. IBID.
- 49. IBID.
- 50. IBID.
- 4WARD Planning, 2017. Carbon County Return on Environment 51.
- Kathy Henderson, 2018. Director of Carbon County Economic 52. Development.
- 53. Headwater Economics, 2019. Public Lands Essay.
- 55. IBID.
- 56. http://content.yardmap.org/learn/habitat-connection/
- U.S. Environmental Protection Agency. 2012. The Economic Benefits of Protecting Healthy Watersheds. EPA: 841- N-12-004, 1.

#### **Glossary**

**Air pollution** The release of harmful matter, particulates, and gases, such as sulfur dioxide, nitrogen oxides, carbon monoxide, and volatile organic compounds, into the air.

**Avoided cost** (AC) Dollars that do not need to be spent on the provision of environmental services, such as improving water quality and removing air pollution.

**Biological connectivity** The ability of individual plants and animals to move across complex landscapes, maintaining regional populations in the short term and allowing species to shift their geographic range in response to habitat needs and climate change.

**Biological control** The dynamic regulation of species populations, including the control of invasive species and unwanted species—such as pests, weeds, and disease vectors (e.g., mosquitoes)—by beneficial insects.

Carbon sequestration The process of carbon capture and long-term storage of atmospheric carbon dioxide (CO2) through photosynthesis. Carbon sequestration describes long-term storage of carbon dioxide or other forms of carbon to either mitigate or defer global warming and avoid dangerous climate change.

Carbon storage The estimate of the total amount of carbon currently stored in the above- and below-ground biomass of a forest. Climate change Regional or local climate patterns, particularly a change apparent from the mid-20th century onward, attributed largely to the increased levels of atmospheric carbon dioxide produced by the use of fossil fuels.

**Conservation design** A planning process that rearranges the development on each parcel as it is being planned so that half (or more) of the buildable land is set aside for open space.

**Contingent valuation** (CV) A survey-based economic technique for the valuation of non-market resources, such as environmental preservation or the impact of contamination. **Cost of damage** (CD) An estimate of monetized

damages associated with the release of carbon or other pollutants.

Keystone Conservation Trust, August 2020

Cost of regulation (CR) Fines and procedures. **Direct market valuation** (DM) Obtaining values for the provision of services.

**Direct investment in a resource** (DI) Investment in water supply facilities or the protection of land.

**Ecosystem function** The habitat, biological, or system properties or processes of ecosystems. **First Order streams** Stream order is a measure of the relative size of streams. The smallest tributaries are referred to as first-order streams. These are headwater streams.

**Flood mitigation** The management and control of flood water movement, such as redirecting flood runoff through the use of floodwalls and floodgates, rather than trying to prevent floods altogether.

*Green Ribbon Landscape* A voluntary 300-foot setback that expands ROE and supports a sustainable economy.

Groundwater Water found underground in the cracks and spaces in soil, sand, and rock. It is stored in and moves slowly through geologic formations of soil, sand, and rock called aquifers. Groundwater is the source of water for streams and supplies water through wells. Habitat The area or environment where an organism or ecological community normally lives or occurs.

*Habitat loss* Demolish and degradation of the natural conditions that animals and plants need to survive.

**Market valuation** (MV) The amount of money paid to purchase credits in a trading market, for example, the price of a carbon credit for air quality, the purchase of a nutrient credit for water quality, or the purchase of potable water.

National Pollutant Discharge Elimination
System (NPDES) permit The NPDES permit
program addresses water pollution by
regulating point sources that discharge
pollutants to waters of the United States.

**Natural capital** A portfolio of natural assets, such as geology, soil, air, water, and all living things.

**Natural habitat regeneration** The process by which vegetation and habitat grow back without human intervention.

**Natural system services** The flow of goods and services that benefits people, directly or indirectly, from ecosystem functions; also called ecosystem services.

*Open space* Land that is valued for aesthetic beauty, recreation, natural process, agriculture, and other public benefits.

Outdoor recreation Activities that can be performed in natural settings, without causing harm.

**Pollination** The process by which pollen is transferred from the anther (male part) to the stigma (female part) of a plant, thereby enabling fertilization and reproduction.

**Replacement cost** (RC) Cost to replace services with man-made systems. For example, the waste assimilation service provided by wetlands could be replaced with chemical or mechanical alternatives (such as wastewater treatment plants). The replacement cost would be the estimated cost of replacing the natural waste assimilation service with chemical or mechanical alternatives.

**Riparian buffer** A vegetated area ("buffer strip") near a stream, 100 feet wide and usually forested, which helps shade and partially protect a stream from the impact of adjacent land uses. It plays a key role in increasing water

quality in associated streams, rivers, and lakes, thus providing environmental benefits. **Soil retention** A system that creates and enriches soil through weathering and decomposition, preventing it from being washed away.

Tax benefits (TB) Adjustment benefiting a taxpayer's tax liability.

Travel cost (TC) Cost of travel and its reflection on the implied value of a service.

Water pollution Sewage, fertilizers, pesticides, oil, silt, and other pollutants that are discharged, spilled, or washed into water, including contaminants from air pollution that settle onto land and are washed into water bodies.

Water quality A measure of the suitability of water for a particular use (drinking, fishing, or swimming), based on selected physical, chemical, and biological characteristics. Water supply A source, means, or process of supplying water, including groundwater aguifers,

reservoirs, streams, rivers, and pipelines. Waste assimilation The method by which forests and wetlands provide a natural protective buffer between natural system activities and water supplies.

# APPENDIX A. Pennsylvania Wildlife Action Plan, 2019

Wildlife Action Plan, Conservation Opportunity Area Tool Results East Coventry Township.

Species of Greatest	SGCN	Priority Score	Occurrence	Habitat	Specific Habitat Requirements
Conservation Concern	Season			Macrogroup(s)	
Blue-winged Warbler	Breeding	1	Likely	Agricultural	Early-mid successional forests and thickets with openings; areas marked by patches of herbs, shrubs, and trees and often located near a forest edge.
Willow Flycatcher	Breeding	1	Likely	Wet Meadow /	Low-elevation shrub swamp, wet meadow, and
(Empidonax traillii)				Shrub Marsh	brushy habitats along streams and the edges of ponds and marshes. Sometimes dry upland sites.
Purple Martin (Progne subis)	Breeding	2	Likely	Agricultural	Having nearby water sources is not necessary in a Purple Martins habitat, however it can be helpful as a food source. Martin housing should be placed in the most open spot available (at least 40 feet, but preferably 60 feet from trees or buildings) and within 100 feet of human housing or activity. Proximity to humans and a wide-open location and flight area will help protect the martins from predators.
Wood Thrush	Breeding	1	Likely	Northern	Second-growth deciduous forest and forest-edge
(Hylocichla mustelina)				Hardwood &	habitats often with available fruit. 500 acres and larger.
				Conifer	larger.
Gray Catbird	Breeding	4	Likely	Urban/Suburban	Dense, shrubby vegetation, including thickets,
(Dumetella carolinensis)				Built	hedgerows, woodland edges, and regenerating clear-cuts.
Louisiana Waterthrush	Breeding	1	Likely	Hardwood &	Mature, forested watersheds with med-high
(Parkesia motacilla)				Conifer	gradient. 250 acres and larger. Headwater (1st- 3rd order) streams, with well-developed banks

					(ravines) and/or plentiful overturned trees with exposed root masses. High-quality stream indicator.
Scarlet Tanager	Breeding	1	Likely	Northern	A wide variety of mature deciduous and mixed-
(Piranga olivacea)				Hardwood &	deciduous forest types. 500 acres and larger.
				Conifer	
Northern	Breeding	1	Likely	Agricultural	Mixture of grasses and shrubs.
Field Sparrow					
(Spizella pusilla)					
Grasshopper Sparrow	Breeding	1	Likely	Agricultural	Indicator for large-scale grasslands; grassland
(Ammodramus					obligate species.
savannarum)					

**Action Impact Score:** Recommended Conservation Actions Benefiting Species of Greatest Conservation Concern. The PA Game Commission can help with more information.

#### High

Land use planning	Action	Priority	Species
		Score	
	Develop landscape-level planning agreements across ownerships in areas where	1	Black-and-White Warbler,
	species occur.  Cluster development, utilities, and associated infrastructure to reduce impacts to		Hooded Warbler Grasshopper Sparrow,
	species.		Field Sparrow
	Implement land use best management practices (e.g., riparian buffers) and erosion and sedimentation plans to protect water quality.		
	Implement land use best management practices (e.g., riparian buffers) and erosion and sedimentation plans to protect water quality.	1	Louisiana Waterthrush

Keystone Conservation Trust, August 2020

Wildlife damage	Manage deer for healthy and sustainable forest habitat.	1	Willow Flycatcher
management			
Fire management	Create or maintain grassland habitat, particularly warm season grasses.	1	Field Sparrow
Conservation area	Conserve trees along streams and rivers, and around wetlands.	1	Louisiana Water Thrush
designation			
	Reduce impacts of Brown Trout in areas managed for native Eastern Brook Trout	!	Brook Trout
	Identify and conserve unprotected large >247 acres (>100 hectares) forest blocks.	1	Scarlet Tanager
Species and habitat	Conduct species distribution and population surveys to support management	1	Scarlet Tanager, Sensitive
management planning	decisions and conservation strategies.		Species
	Manage deer for healthy and sustainable forest habitat.		
Create new habitat or	Identify areas of unnaturally acidified soils and restore using terrestrial lime	1	Wood Thrush, Kentucky
natural processes	application.		Wood Thrush
	Actively manage habitat (e.g., controlled burns) to promote presence of the species.		Black-and-White Warbler
Vegetation management	Conserve, create, or restore habitat for this species.	1	Willow Flycatcher
Private sector standards	Reduce straight, 'hard edges' between field and forest by creating a young forest	1	Willow Flycatcher
and codes	transition between the habitats.		
Water management	Determine the impact of pesticide use and contaminant bioaccumulation.	2	Purple Martin
Vegetation management	Create patches of forest openings and young forest habitat (i.e., multiple age	4	Gray Catbird
	stands) through best management practices (e.g., controlled burns or timber harvest).		
	Create or maintain grassland habitat, particularly warm season grasses.	1	Field Sparrow
Land use planning	Cluster development, utilities, and associated infrastructure to reduce impacts to species.	1	Wood Thrush
State Regulations	Cluster development, utilities, and associated infrastructure to reduce impacts to species.	1	Scarlet Tanager

Keystone Conservation Trust, August 2020

Fire management	Conserve grassland habitat using best management practices (e.g., controlled	1	Grasshopper Sparrow
	burns) to prevent conversion to non-grassland habitat.		
	Maintain or create habitat mosaics, including shrubs, with fire.	1	Field Sparrow
Coordination and	Coordinate planning of new roads, pipelines, and powerlines to avoid large forest	1	Black-and-white Warbler,
Administration	blocks, or use existing corridors.		Hooded Warbler
Partner/stakeholder	Develop education curriculum about the species and threats facing the species.	2	Purple Martin
engagement			
Legislation	Monitor climate change indicators, such as water temperature and prey	1	Louisiana Water Thrush
	populations.		